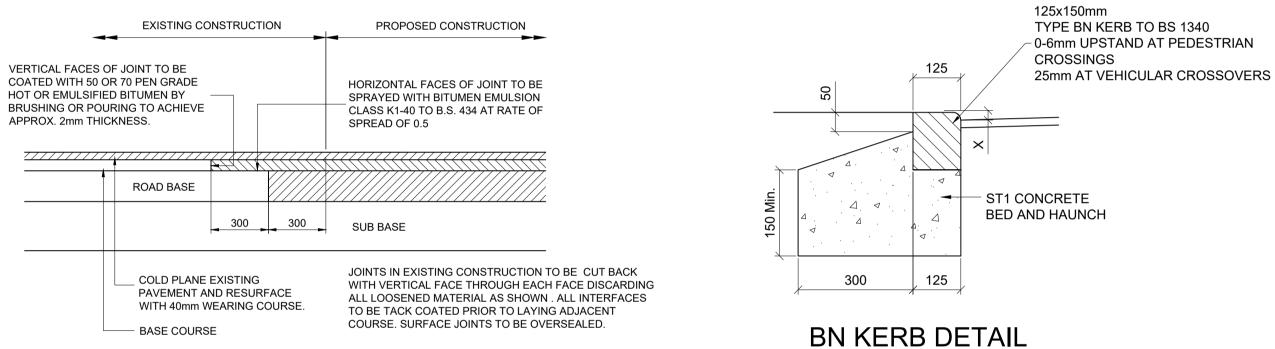


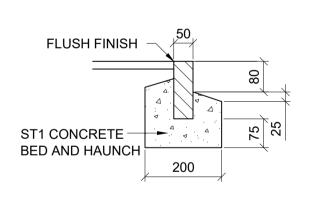
## TSR & GD DIAGRAM 1020.1

Scale 1:20

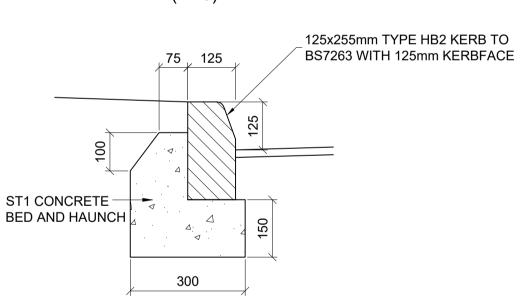


## TYPICAL TIE-IN DETAIL (CARRIAGEWAYS & FOOTWAYS)

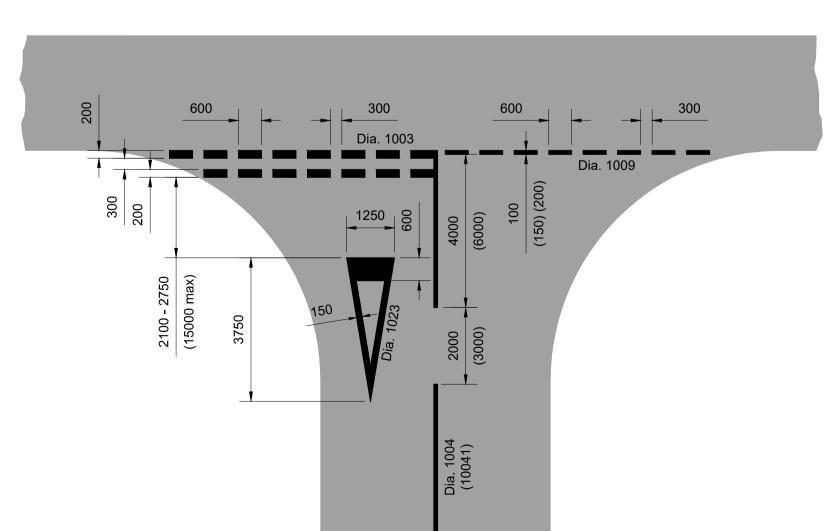
Scale 1:20



EF KERB DETAIL (1:10)



HB2 KERB DETAIL (1:10)



TYPICAL JUNCTION LINING DETAIL


SITE GRID REFERENCE: SS817766 (281785mE, 176695mN)

NOTES

REFERENCE 6581 DATED APRIL 2023

FOUL & SURFACE WATER DRAINAGE SUBJECT TO S104 & S106 APPROVALS HIGHWAY WORKS SUBJECT TO BRIDGEND **COUNTY BOROUGH COUNCIL S278 APPROVAL** 

ANY WORKS CARRIED OUT PRIOR TO THE ISSUE OF RELEVANT APPROVALS ARE ENTIRELY AT THE **DEVELOPER'S RISK** 



**SECTION 278 WORKS GENERAL ARRANGEMENT** 

AS SHOWN APR 2023 INT22155 001

PLAN